## Poike's Theory presents:

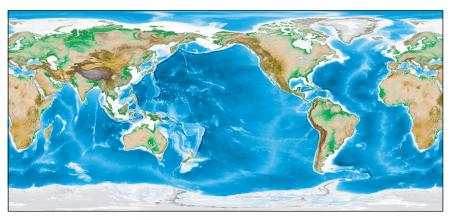




GOOGLE EARTH

## BOOT CAMP #3

## DISCOVER THE DRAG MARKS PATTERN ON THE DEEP OCEAN FLOOR!

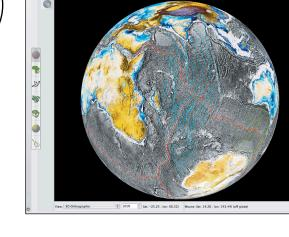


Final Programme Control Progra

**GPLATES** 

HI, MY NAME IS **LILY** AND I'M GOING TO SHOW YOU HOW YOU CAN DISCOVER THE **DRAG MARKS** 

PATTERN
ON THE
DEEP OCEAN
FLOOR!



WITH SIMPLE
AND FREE TOOLS LIKE
GOOGLE EARTH AND
GPLATES, YOU CAN LOAD
NOAA\*1 MAPS
AND POIKE'S
MAPS!



Meeting point of the Mid-Oceanic Ridge and the Ridge 07

over 4 km
drop

5.158 meters

Sign meters

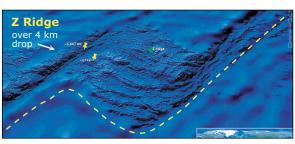
Name 00


Sign meters


Sign meters


Aloge 07

A







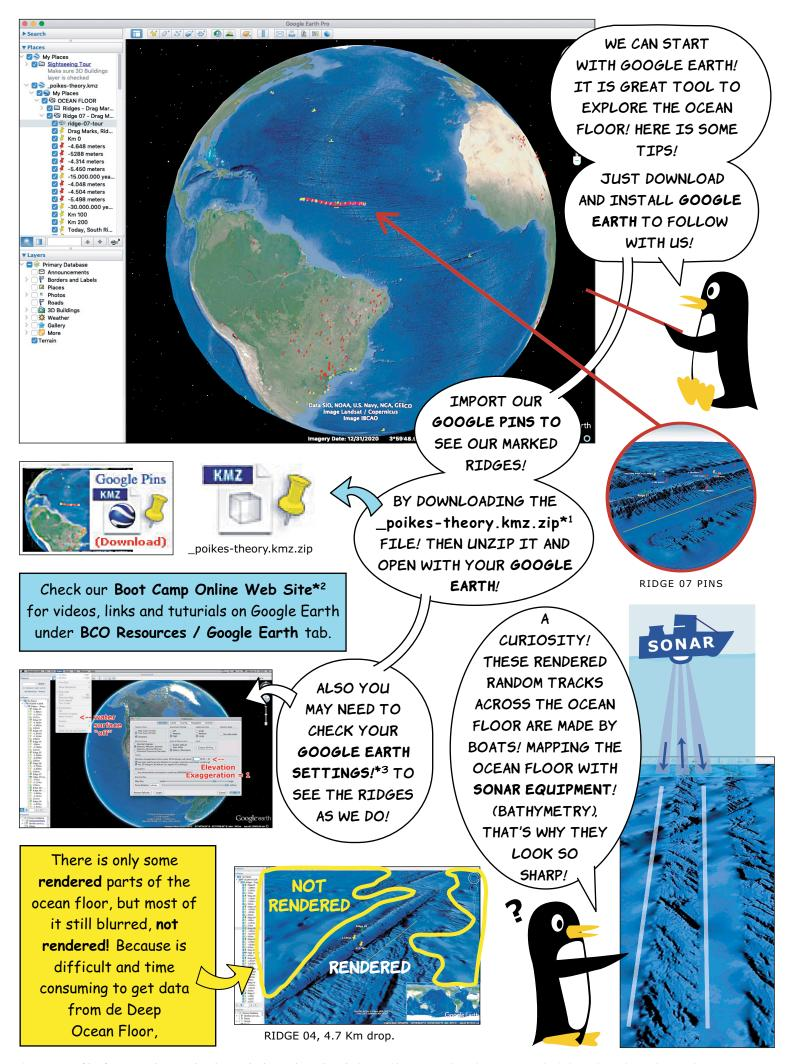


COME WITH US TO
EXPLORE THE CHAINS OF
MOUNTAINS IN THIS
INCREDIBLE PATTERN OF THE
DEEP OCEAN FLOOR!


in the **PDF version**, the text with **ASTERISK** \* will have a **Hyperlink** to the **Internet** at the footer.

www.poikestheory.com.br





- \*1 KMZ file for Google Earth, direct link to download: http://www.poikestheory.com.br/\_kmz/\_poikes-theory.kmz.zip
- \*2 Boot Camp Online Web Site. (Publications and Resources) Web Site: http://www.bootcamp.poikestheory.com.br
- \*3 Google Earth Settings: (our settings) http://www.poikestheory.com.br/bco/ge-settings.html




- \*4 You Tube Video Tour: 00a Deep Ocean Floor Ridges (en-us), https://youtu.be/TWLxrMioiE8
- \*5 You Tube Video Tour: Ridge 07 no water, https://youtu.be/XmAPIFZt8XM
- \*6 You Tube Video Tour: Ridge 07 with water, https://youtu.be/tKJ5uv2igAI



ETOPO 1 BEDROCK



ORIGINAL



You can see our videos on **Etopo1 Bedrock** Map being adjusted on **How** 

we work our maps\*1.


IT TOOK
HIM SOME TIME
TO FIGURE OUT
HOW TO ADJUST THE
SHADOWS ON THE
ETOPO1 BEDROCK
MAP!

BUT IT WAS WORTH \
IT! THIS PROCESS
INCREASED THE RIDGES
\VISUALIZATION! /

GRAYSCALE HILL SHADE



AN IMPORTANT TOOL! GPLATES!
WITH GPLATES INSTALLED YOU CAN LOAD OUR
MAPS AND LAYERS ONTO THE GLOBE FOR VISUAL
ANALYSIS! COMPARE IT WITH GOOGLE EARTH!
AND PLAY THE PALEOMAP TIMELINE!



Our Tuturials for GPlates\*3
we'll focus on how to use GPlates as
a Visual Interface, showing how to
load maps and layers into the globe,
and play the Paleomap Timeline for
visual analysis. GPlates advanced
features like phyton programing
won't be covered, for that you can
look at Earth Byte Web Site and
GPlates Portal

ON
THIS COMPOSITE
MAP YOU ALREADY CAN
SEE SOME OF MANY
INTERCONTINENTAL
RIDGES!

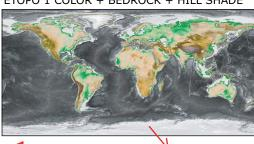
AND WE HAVE A
NICE COLLECTION
OF MAPS FOR
DOWNLOAD AT OUR
WEB PAGE! POIKE'S
THEORY, EARTH
MAPS\*2

EarthByte Web Site\*3

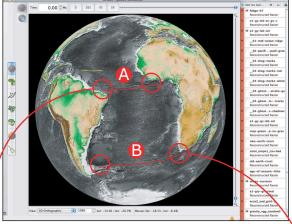


A LONG TIME AGO! BEFORE
I WAS EVEN BORN! GRANDPA POIKE
WAS ALREADY WORKING ON THESE MAPS!
SINCE THE EARLY 2000S! ADJUSTING
AND OVERLAYING THEM!
LOOKING FOR A BETTER VIEW OF THE
DEEP OCEAN FLOOR!

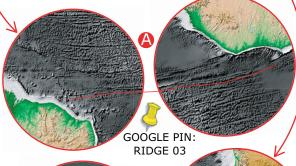
ETOPO 1 COLOR + BEDROCK + HILL SHADE








NO GRAVITY MAP OVERLAY





GPlates Portal\*3



GPlates Download\*3

0 0	) https://www.gelaus.org/download/	- 0
(6	@News 27 Carlery & Features ▲ Download ■ Documentation ■ Publications or Education >	(People
	Download GPlates and Data	
	Download GPlates	
	The surrord slidble refecce of GiPlates is GiPlates 2.5, released in April 2024	
	Descritod GPlates 2.5 (the food 'species')	
	The current stable release of pyOPlates is pyOPlates 1.0 Enr.L. released in Dec 2004	
	Install pyGPlates 1.0.0rc1	
	The current stable release of GPlassly:	
	Install GPlately 1.3.0	
	GPtotos	
	Ready-to-use bittery packages are available to install OPlanes on Windows, macCS and Uburitis. These also include the OPlanes-compatible prodein described below.	
	For Windows, we provide anour installer for a 64-bit rension of Offsites on a 64-bit rension of Windows We also receive ao. (a. No for more who wish it are Offsites without benefits of a standard of the control of the	

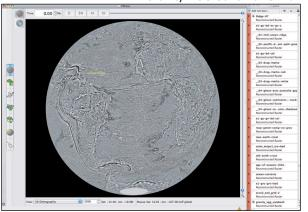
- \*1 How we work our maps (videos) http://www.poikestheory.com.br/bco/how-to-maps.html
- \*2 Poike's Theory Earth Maps (our maps collection) http://www.poikestheory.com.br/\_earth-maps.html
- \*3 Gplates (links, tuturials and videos) http://www.poikestheory.com.br/bco/earthbyte-gplates.html

Seafloor features Are Revealed by the Gravity Field.\*4



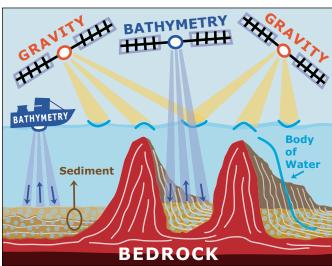
< Improved Gravity Map Reveals New Mountains Under the Sea. $^{*1}$ 

Gravity VGG Sandwell Smith



SO THE ACADEMICS DR. SANDWELL\*2, DR. SMITH\*3 AND THEIR COLLEAGUES IMPROVE THE GRAVITY MAP! GIVING US A LOT MORE DETAIL IN TO THE DEEP OCEAN FLOOR!


SHOWING MORE DETAILS OF THE BEDROCK UNDER THE SEDIMENT! REVEALING AN INCREDIBLE INTERCONTINENTAL PATTERN OF MOUNTAIN RANGES!

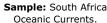


Bathymetry (Sonar) focuses on the topography of the Ocean Floor.

**Gravity** explores the subsurface structure based on gravitational variations.

Oceanic currents work the body of water, and the gravity mapping measure with precision the surface, since the water is incompressible,








tiny bumps on the sea surface are compared and combined with previous gravity measurements.


WITH THE NEW GRAVITY MAP! OUR COMPOSITE NOW SHOW THAT THE BEDROCK CONTINUES ALL THE WAY TO THE CONTINENTAL EDGES!

NOW WE CAN SEE MORE OF THIS PATTERN! ALL OVER THE DEEP OCEAN FLOOR!

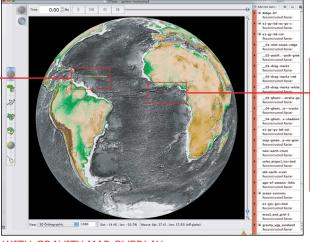


AFTER GRAVITY OVERLAY







ETOPO 1 COLOR + BEDROCK + HILL SHADE + GRAVITY



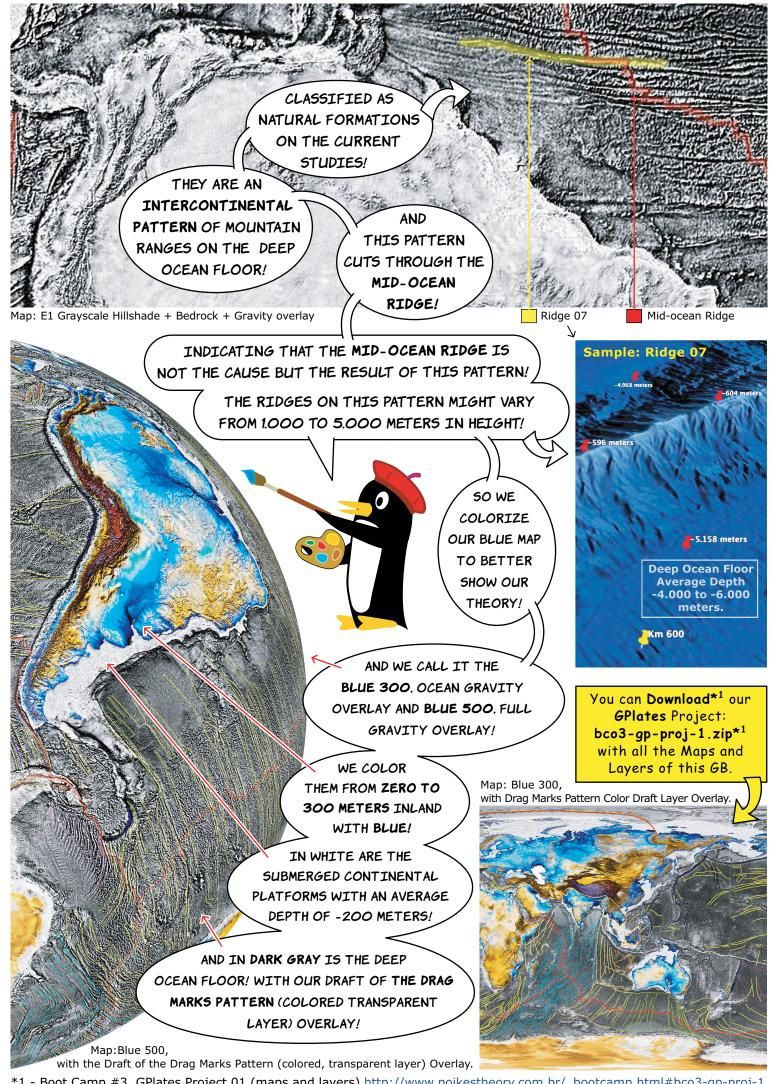
WITH GRAVITY MAP OVERLAY




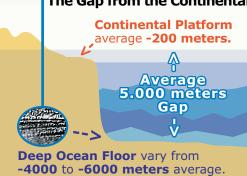




- \*1 Improved Gravity Map Reveals New Mountains Under the Sea. http://www.poikestheory.com.br/bco/n-improved-gravity.html
- \*2 Dr. David Sandwell of the Scripps Institution of Oceanography. http://www.poikestheory.com.br/bco/dr-sandwell.html
- \*3 Dr. Walter Smith of the National Oceanic and Atmospheric Administration. http://www.poikestheory.com.br/bco/dr-smith.html
- \*4 Seafloor features Are Revealed by the Gravity Field. http://www.poikestheory.com.br/bco/n-seafloor-features.html








Mid range topography average +800 meters.

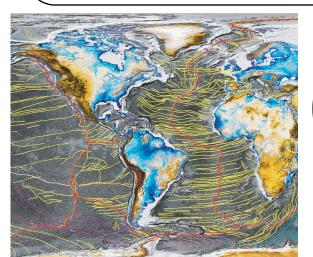
Deep Oceanic - Ridges might vary from 1.000 to 5.000 meters height.



WE ARE GOING TO SHOW HOW
THE STUDY OF THIS PATTERN
ALLOW US TO BACKTRACK THE
CONTINENTAL DRIFT!

SO LET'S INSPECT

TO HELP US, GRANDPA POIKE DRAW THIS DRAFT OF THE DRAG MARKS PATTERN! IN COLOR AND A VERSION IN A SEE THROUGH LAYER!



AND YOU CAN VIEW OR
DOWNLOAD OUR BLUE MAP\*2
ONLINE WITH OR WITHOUT
THE DRAG MARKS PATTERN LAYER
AT OUR EARTH MAPS
WEB PAGE!\*2


THIS APPROACH WILL UNLEASH A NEW
PERSPECTIVE ON THE HISTORY OF THE PLANET!

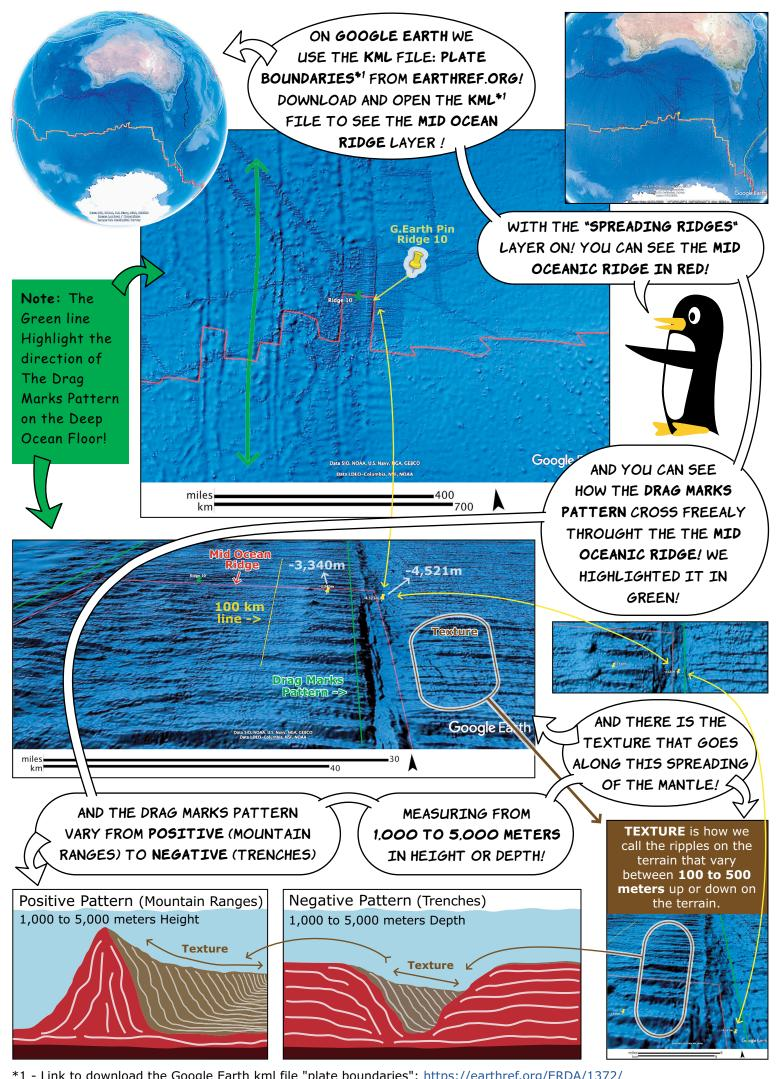
ON
AND THERE IS MUCH MORE...

TO BE CONTINUED....

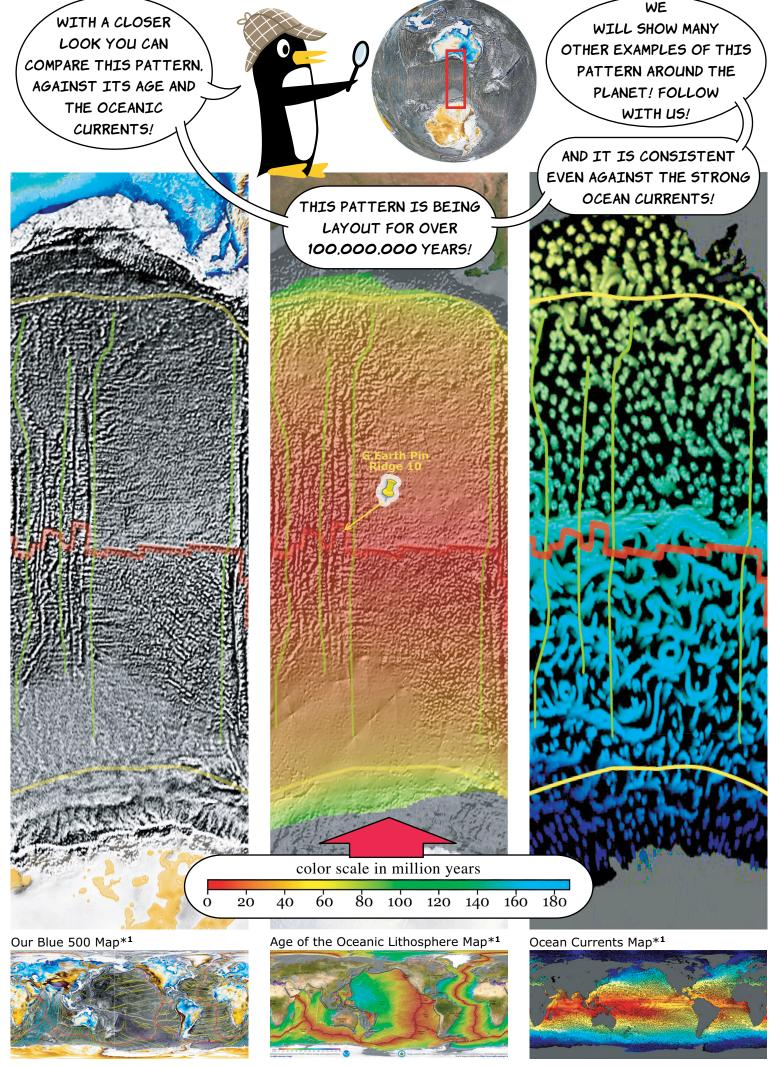
Blue 500 w/ Transparent Color Drag Marks Pattern Layer Overlay


Map:





\*1 - Link to download the Google Earth kml file "plate boundaries": https://earthref.org/ERDA/1372/ Source: EARTH REFERENCE DATA AND MODELS - EarthRef.org https://earthref.org/







NOW
ASIA! IT CAN BE
BACKTRACKED WITH
THE DRAG MARKS PATTERN
ALL THE WAY FROM
ANTARCTICA!



AND THE
PATTERN CUT ACROSS
THE MID-OCEAN RIDGE
ON THREE DIFFERENT
SEGMENTS!

Numbers in Pink for the crossing points

